

Figure 1. HSAAP Site Map

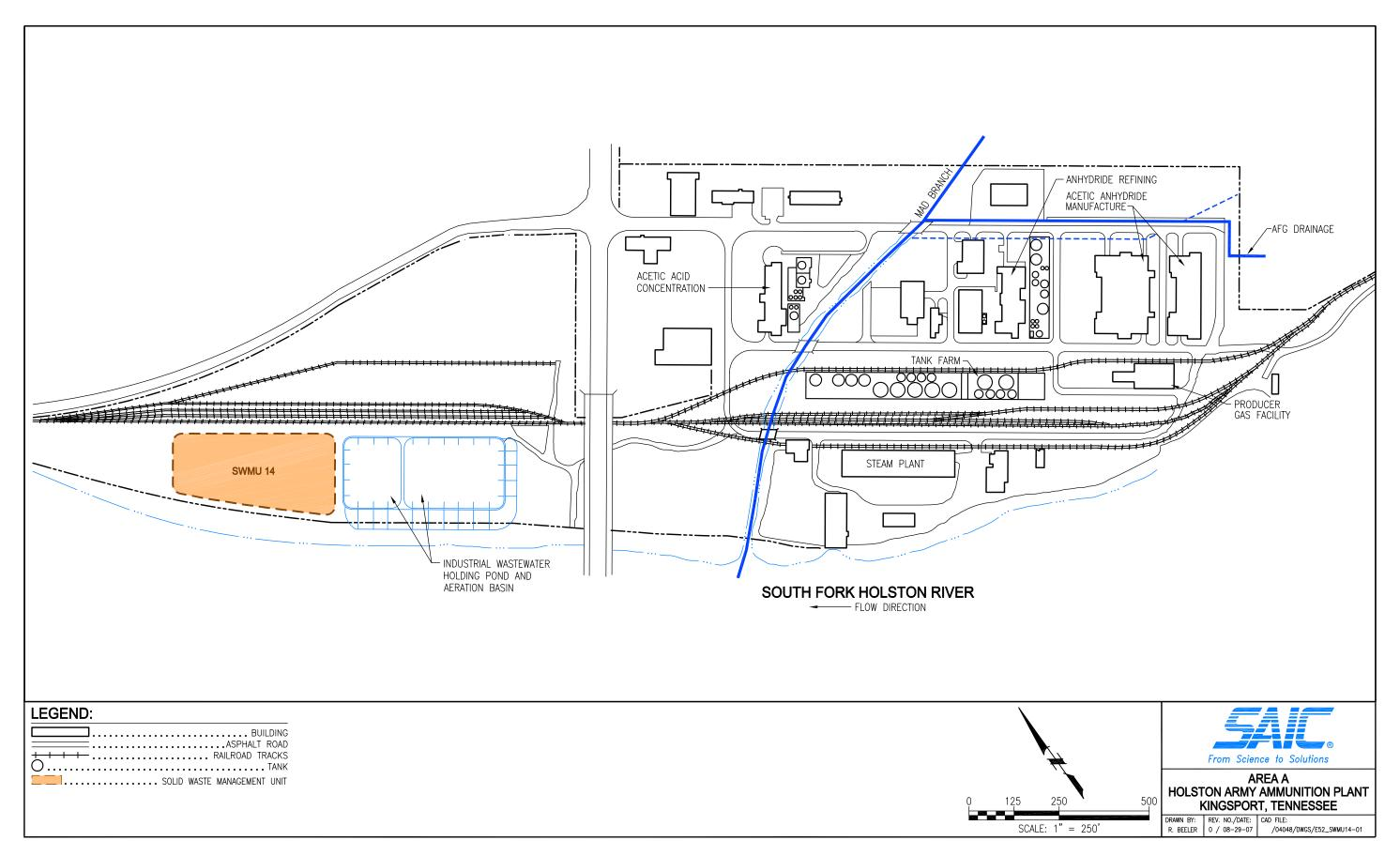
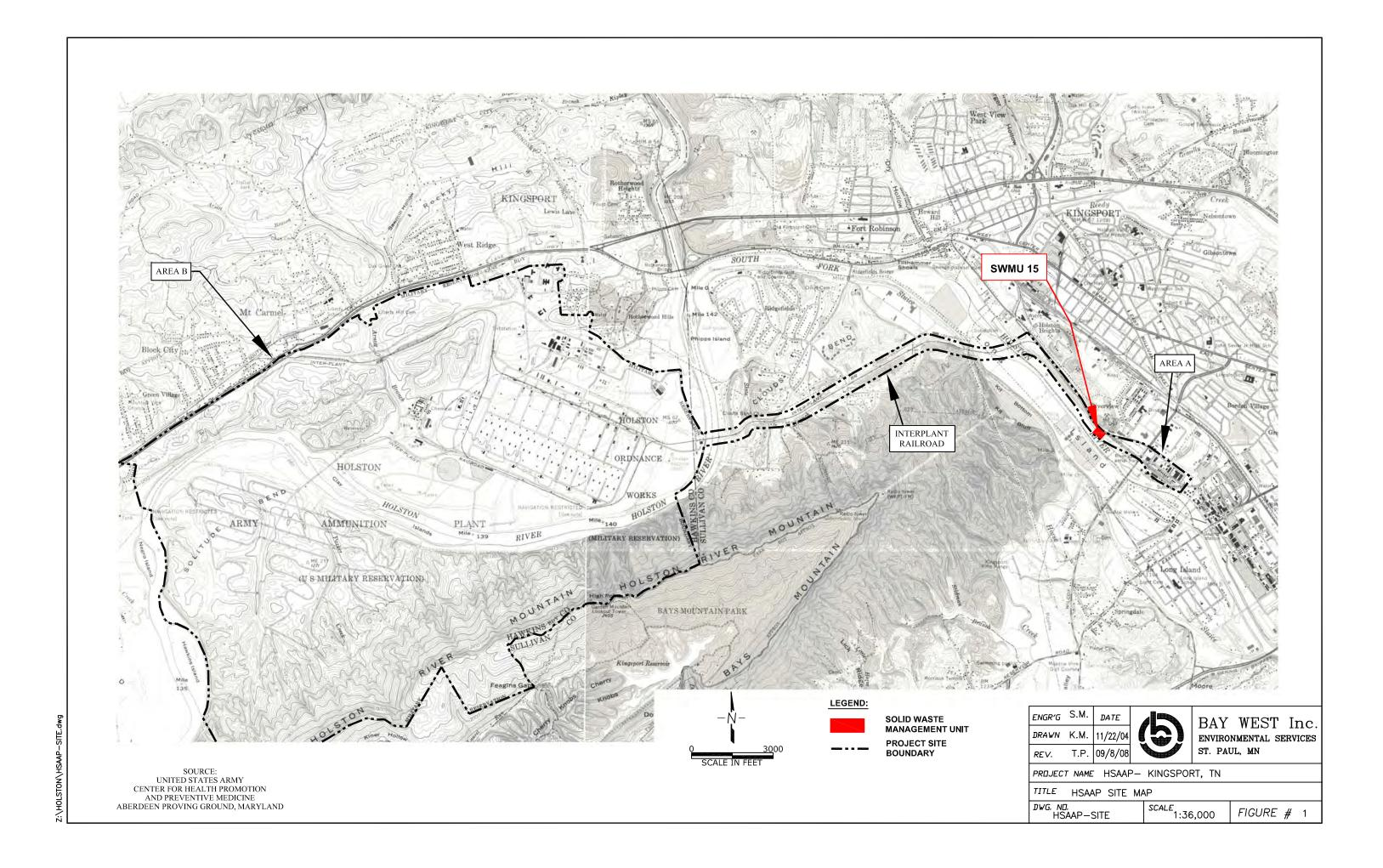
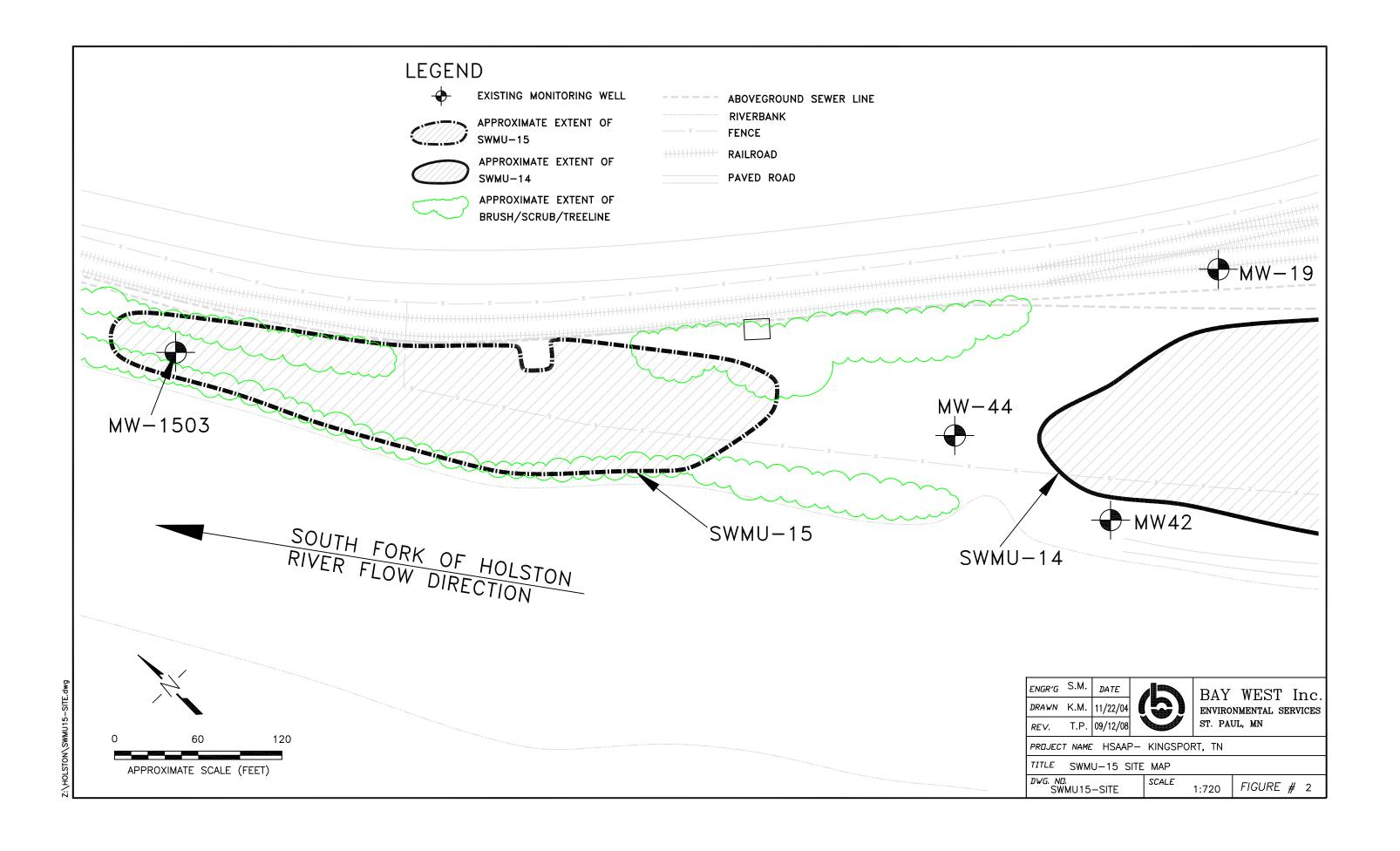
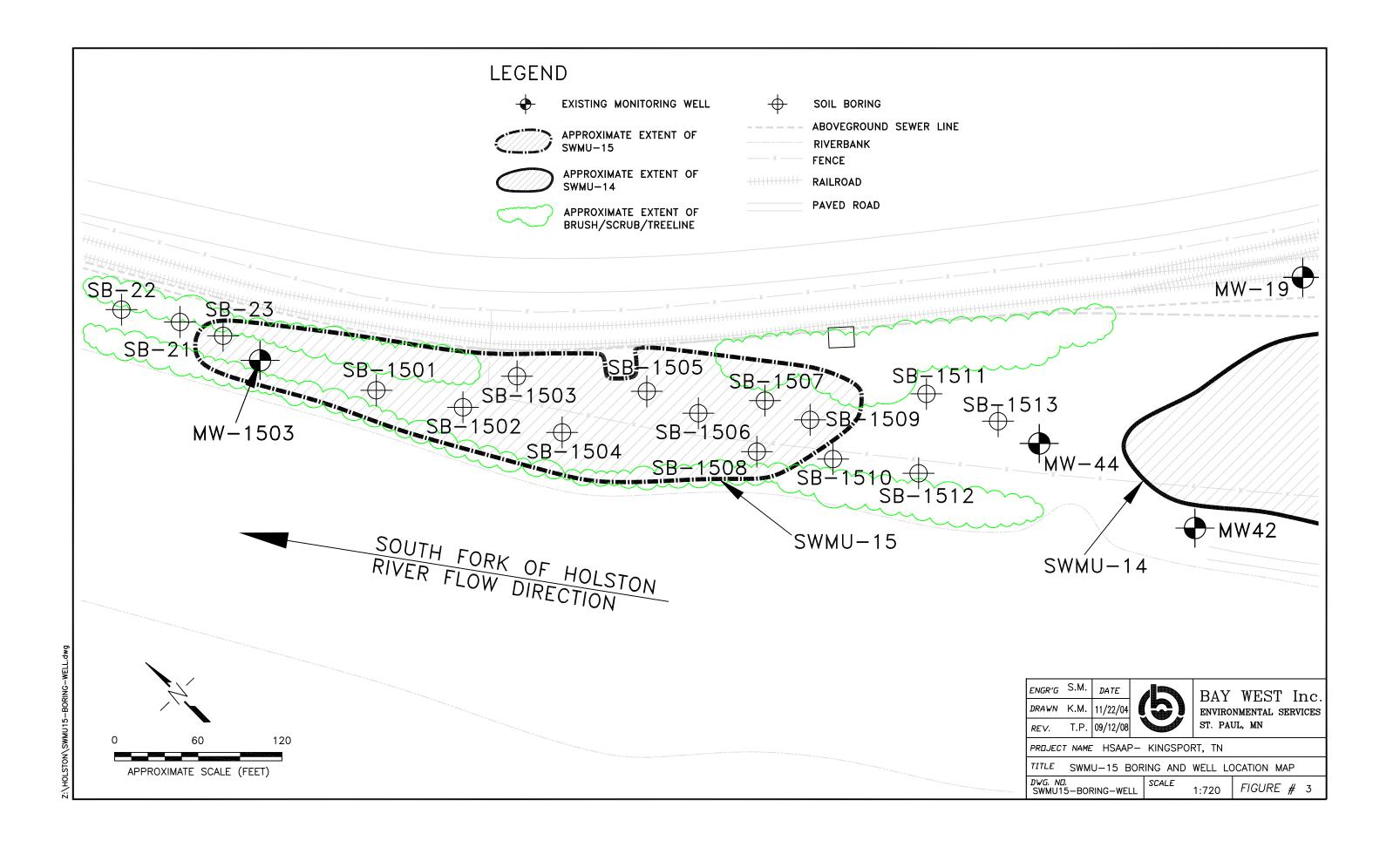
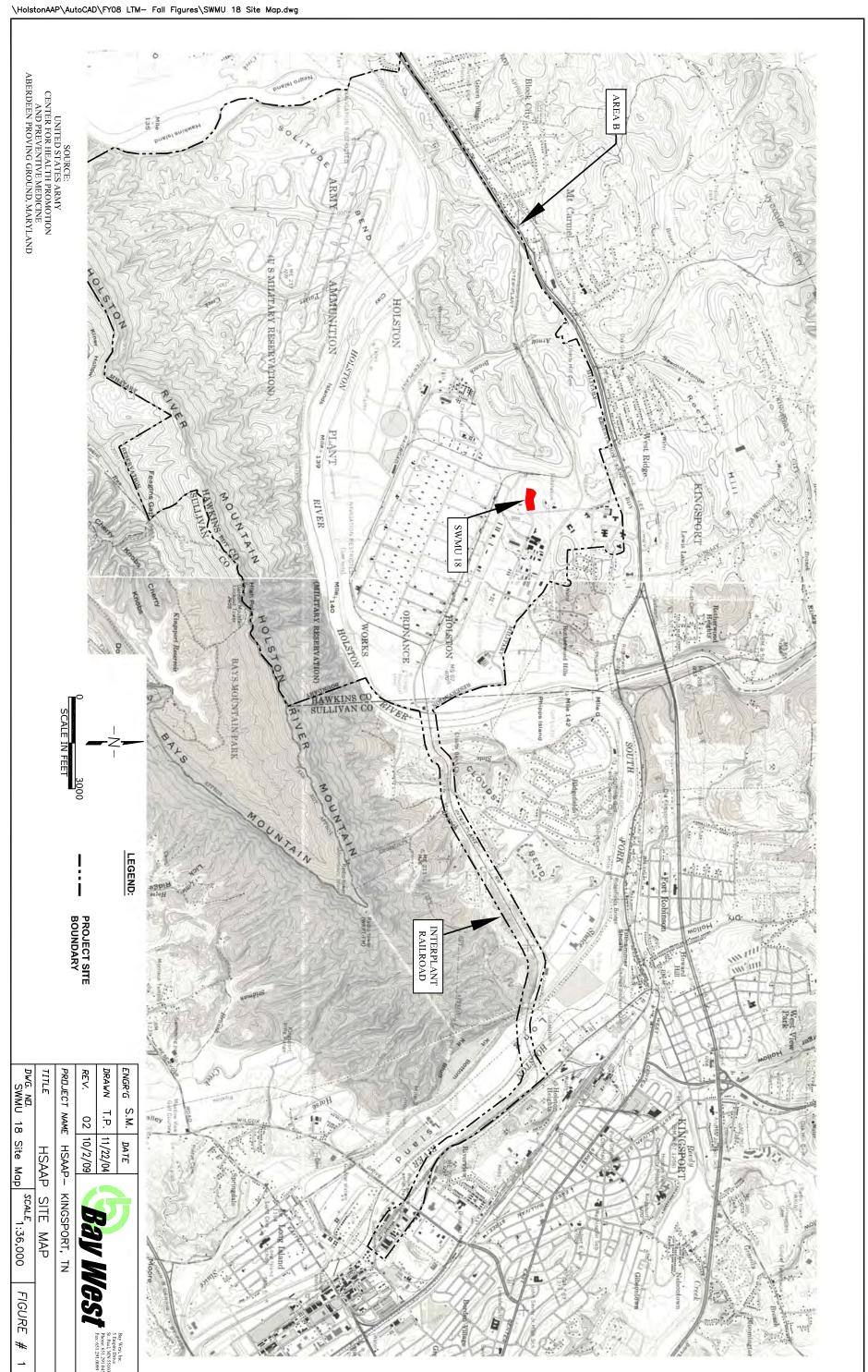


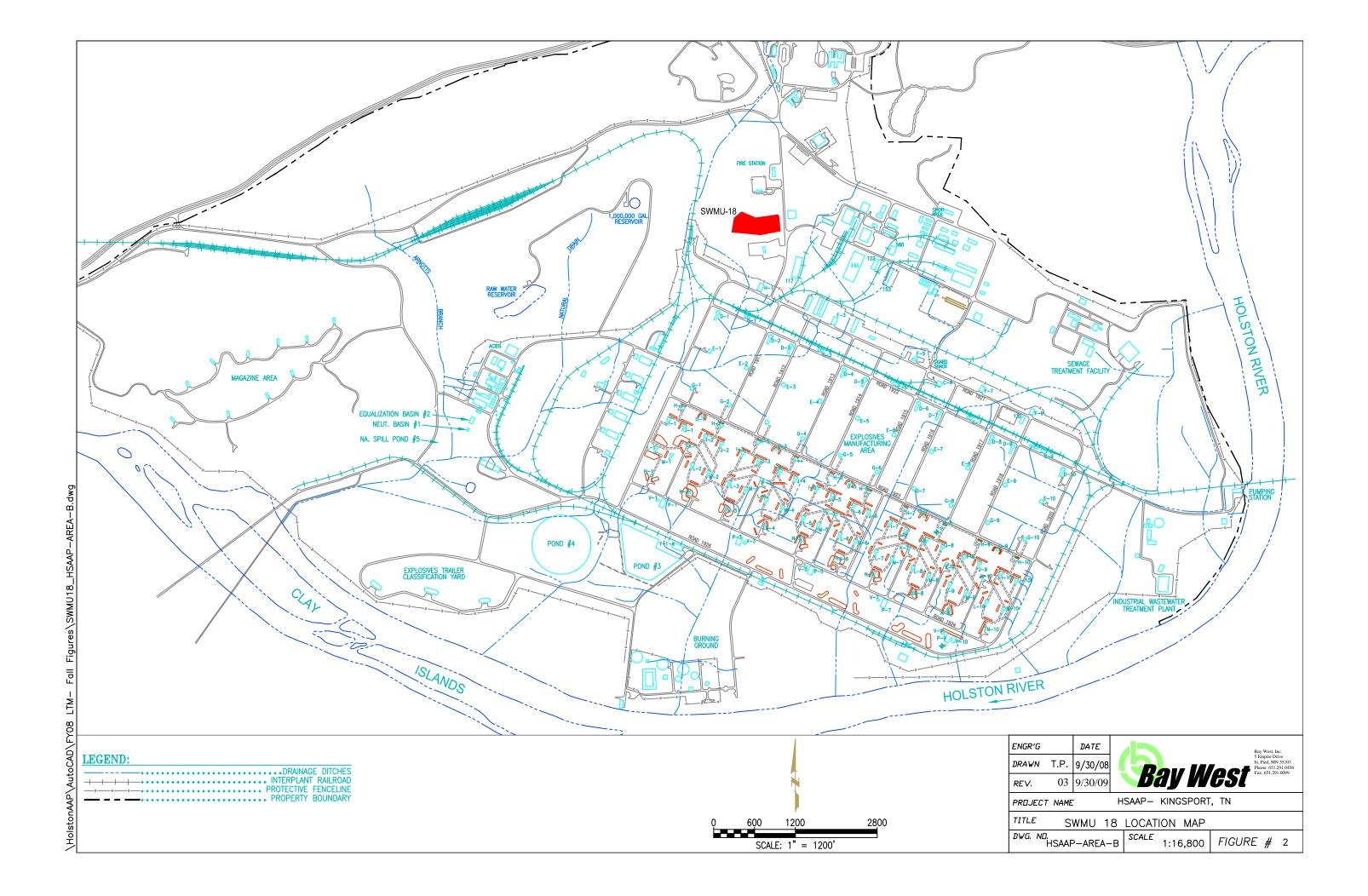
Figure 2. Location of SWMU 14 at HSAAP Area A

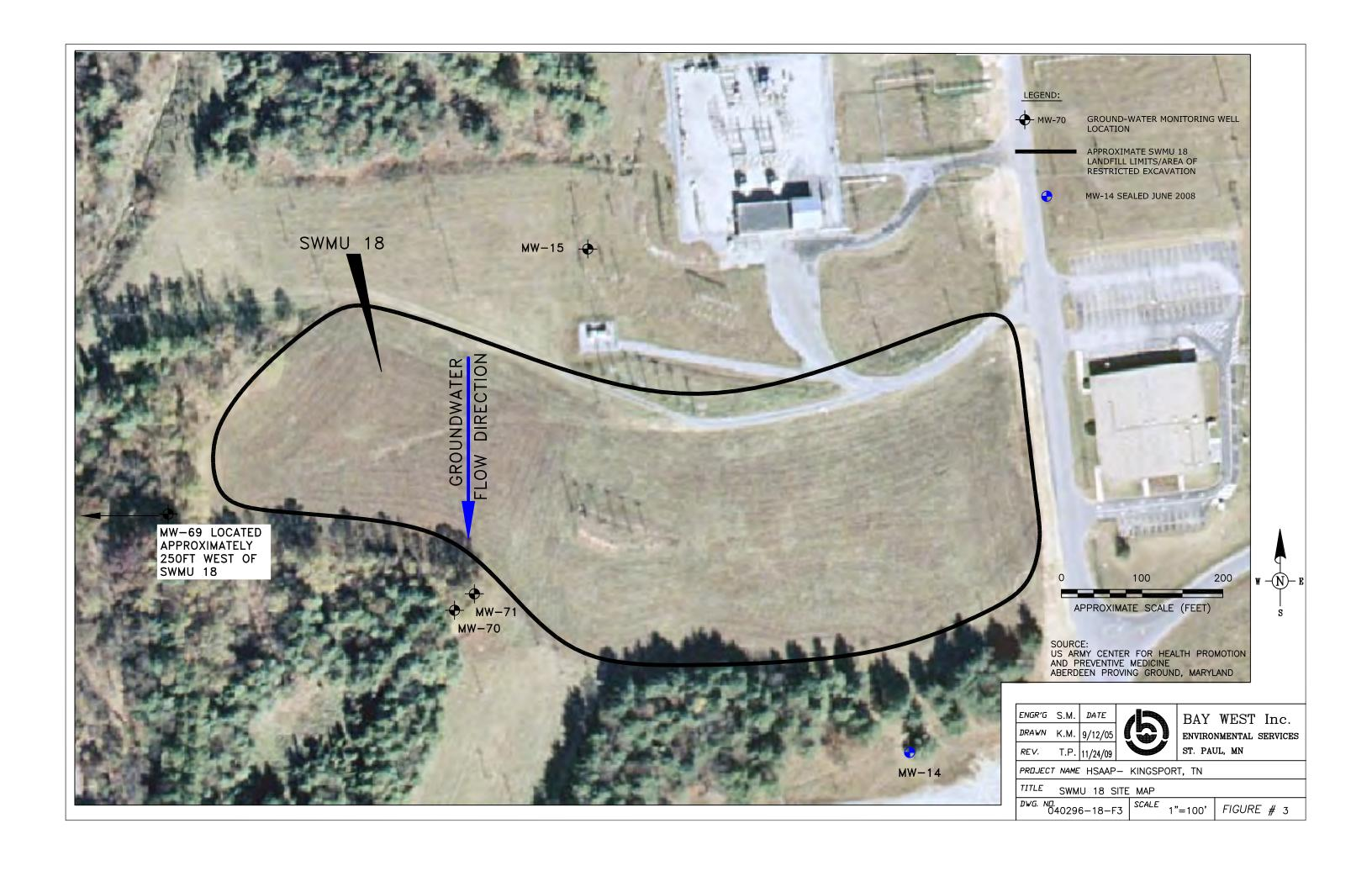












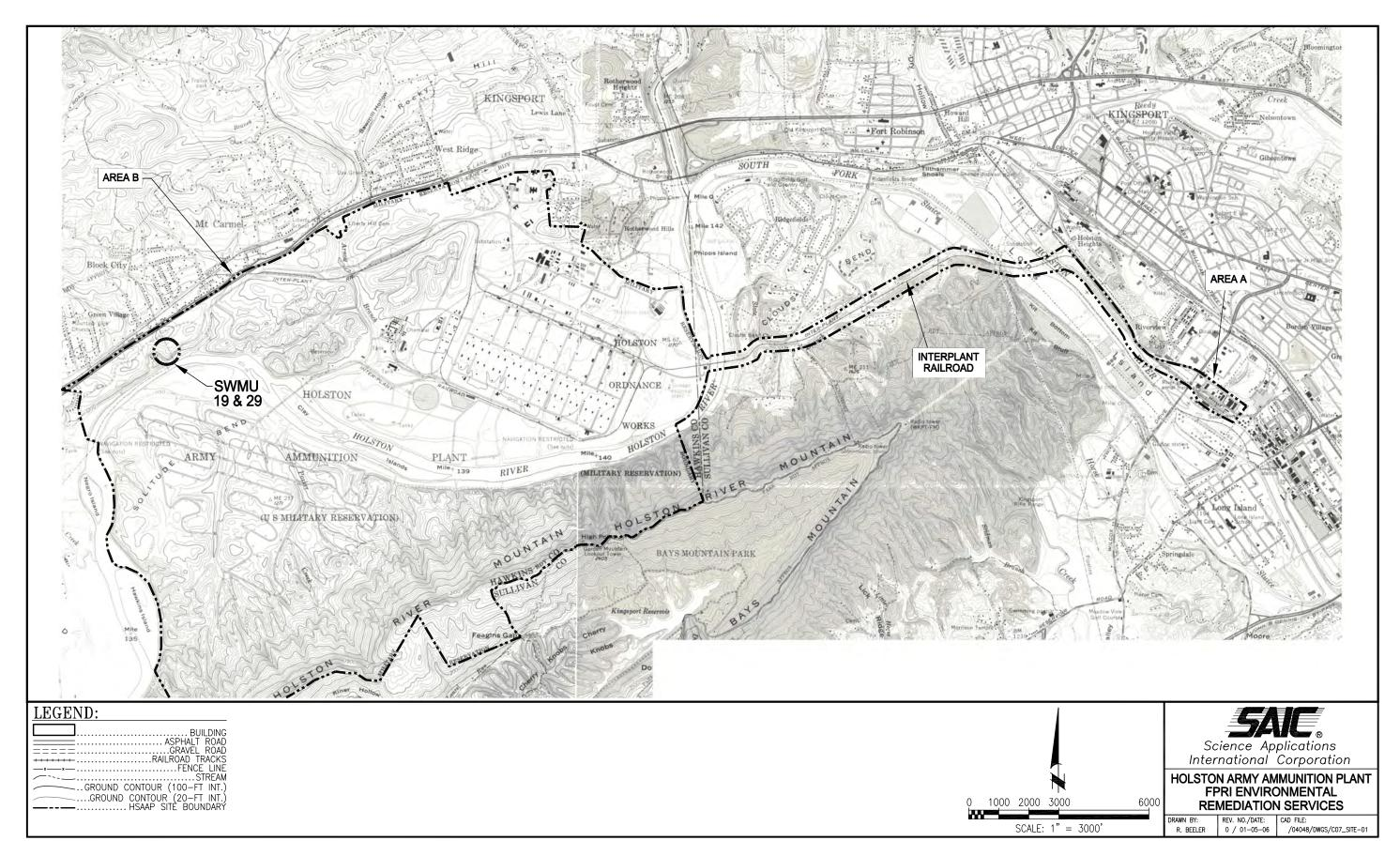


Figure 1. Location of SWMUs 19 and 29 at HSAAP

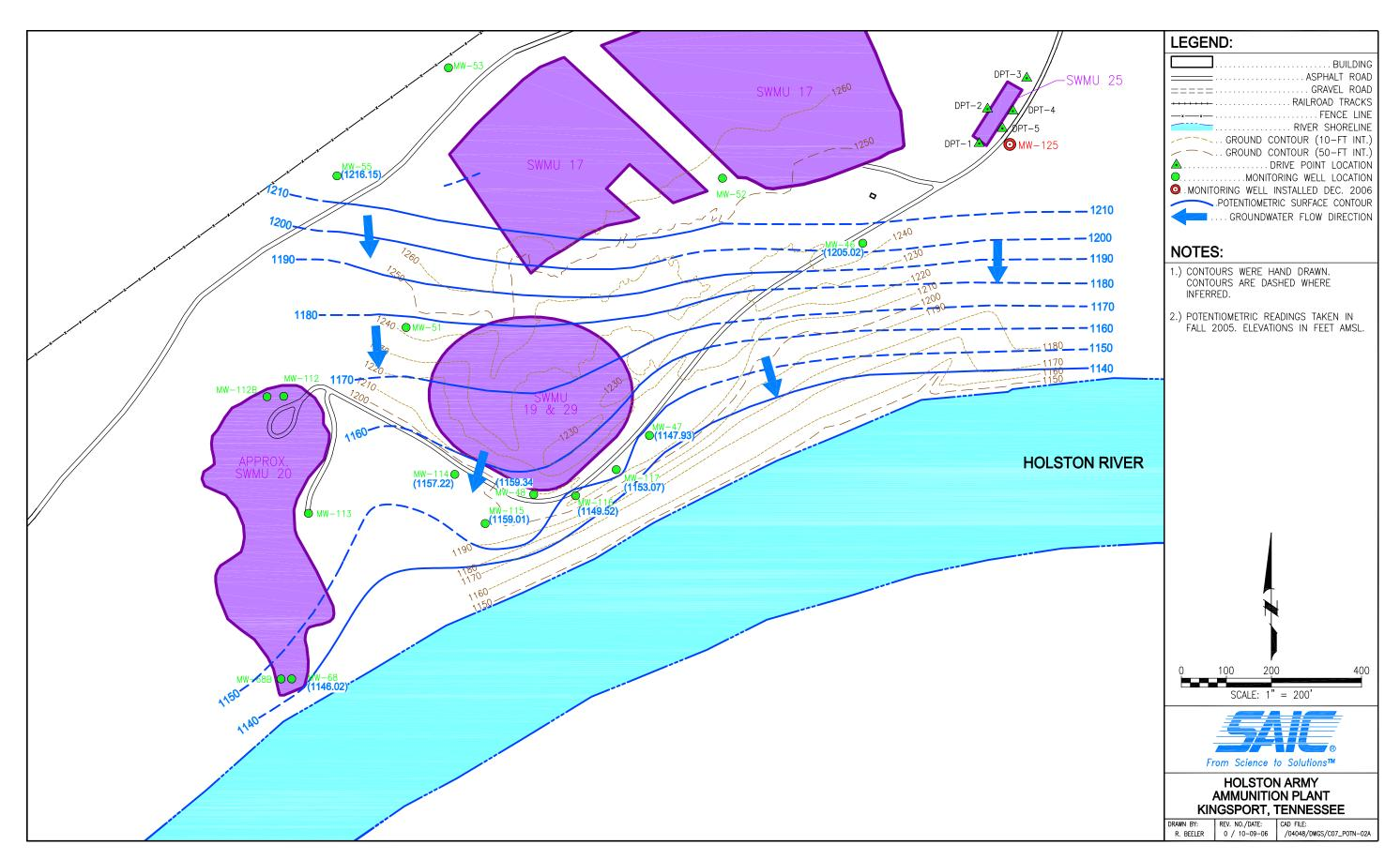


Figure 2. Groundwater Potentiometric Surface at SWMUs 19 and 29, Fall 2005

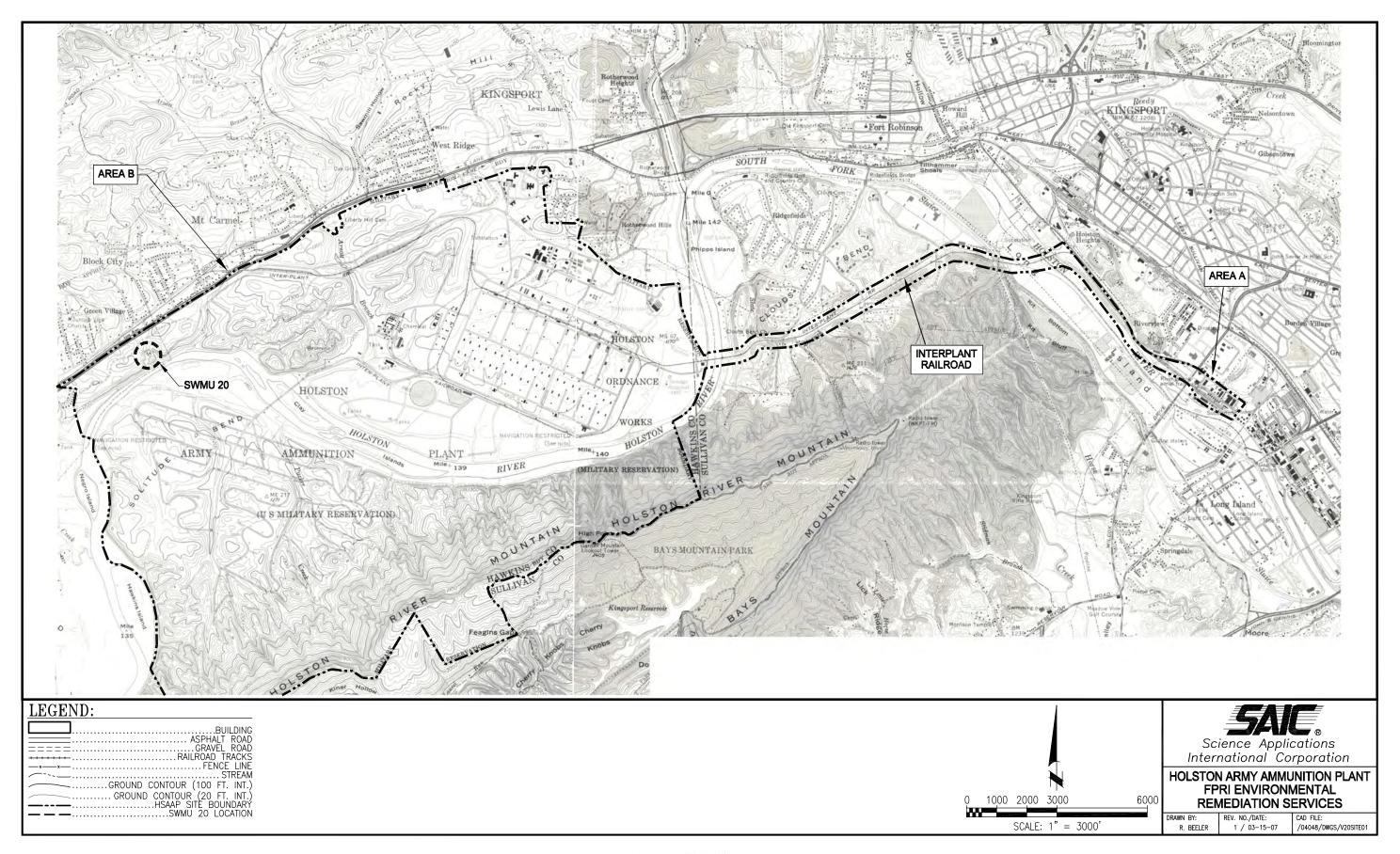


Figure 1. HSAAP Site Map

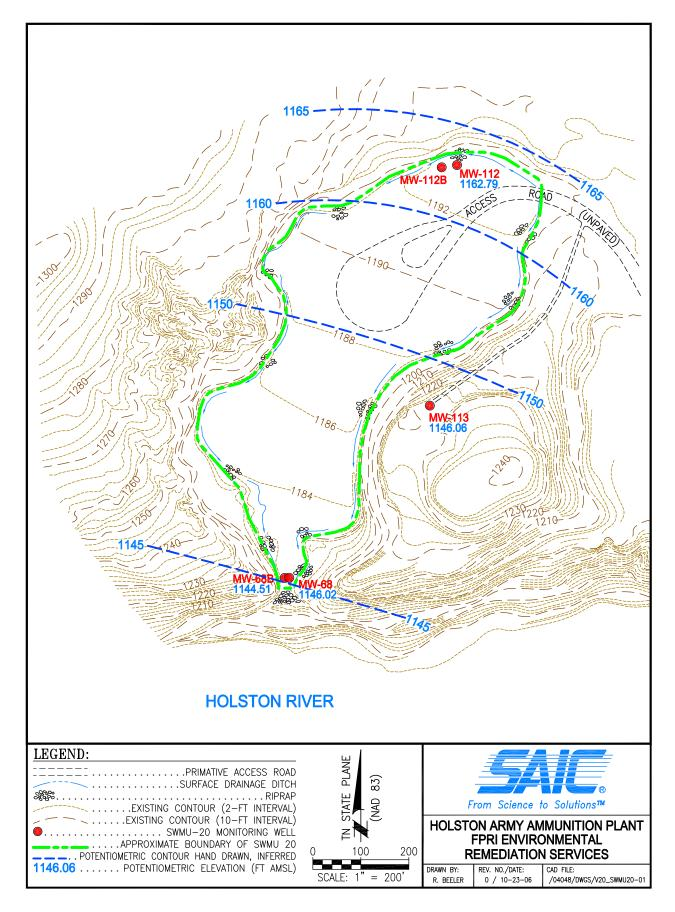


Figure 2. SWMU 20 Site Map and Potentiometric Surface, October 2005

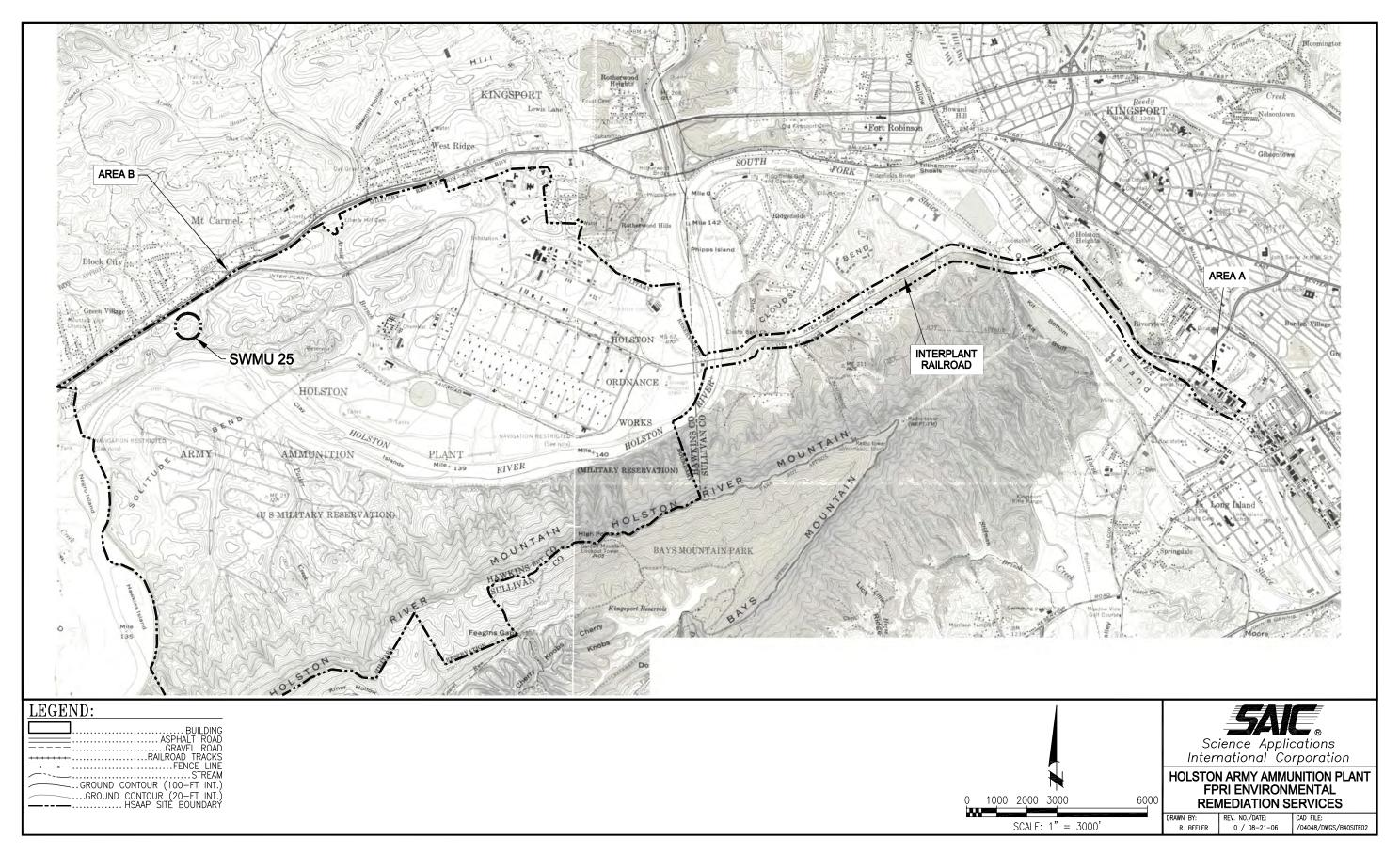


Figure 1. HSAAP Site Map

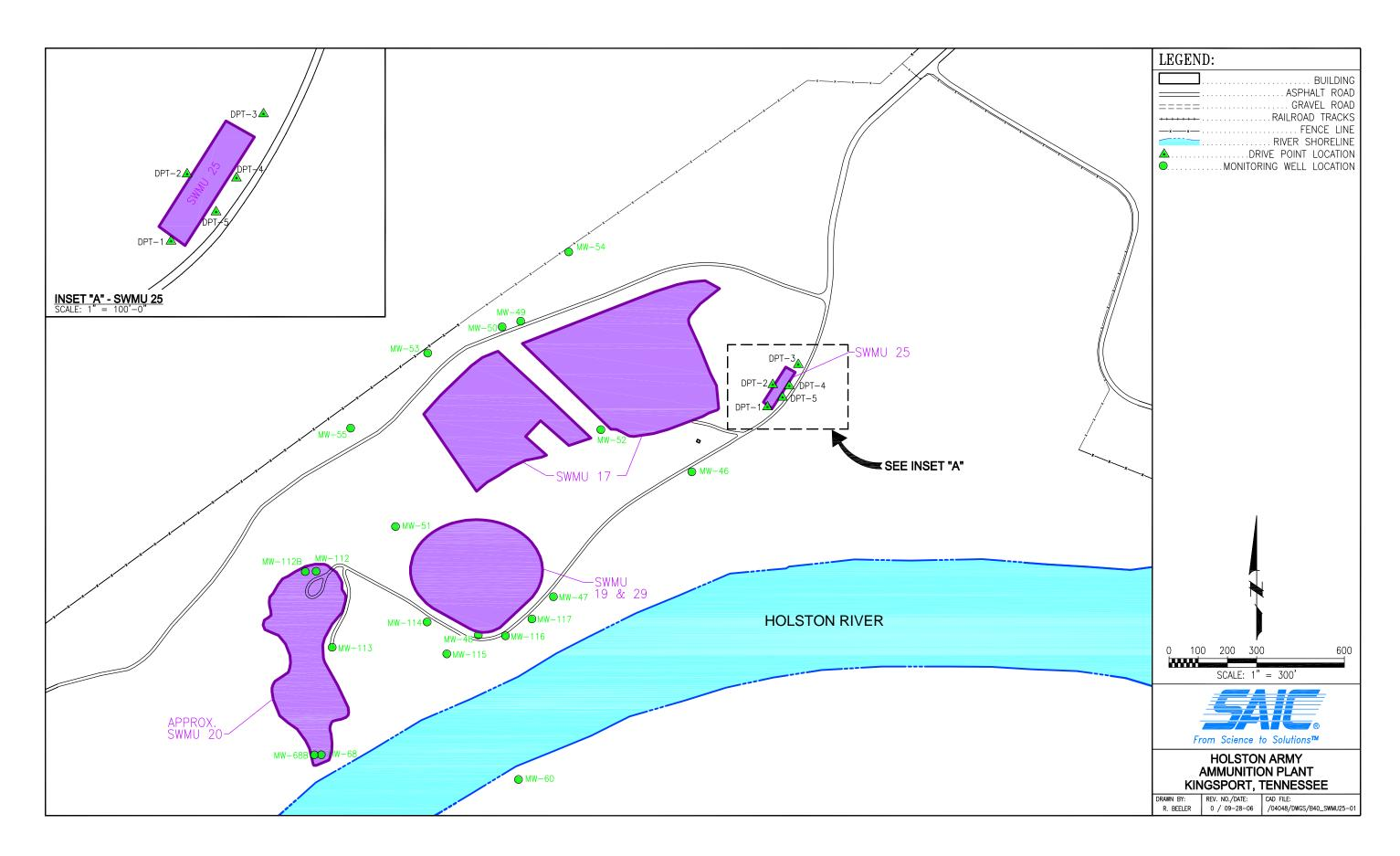
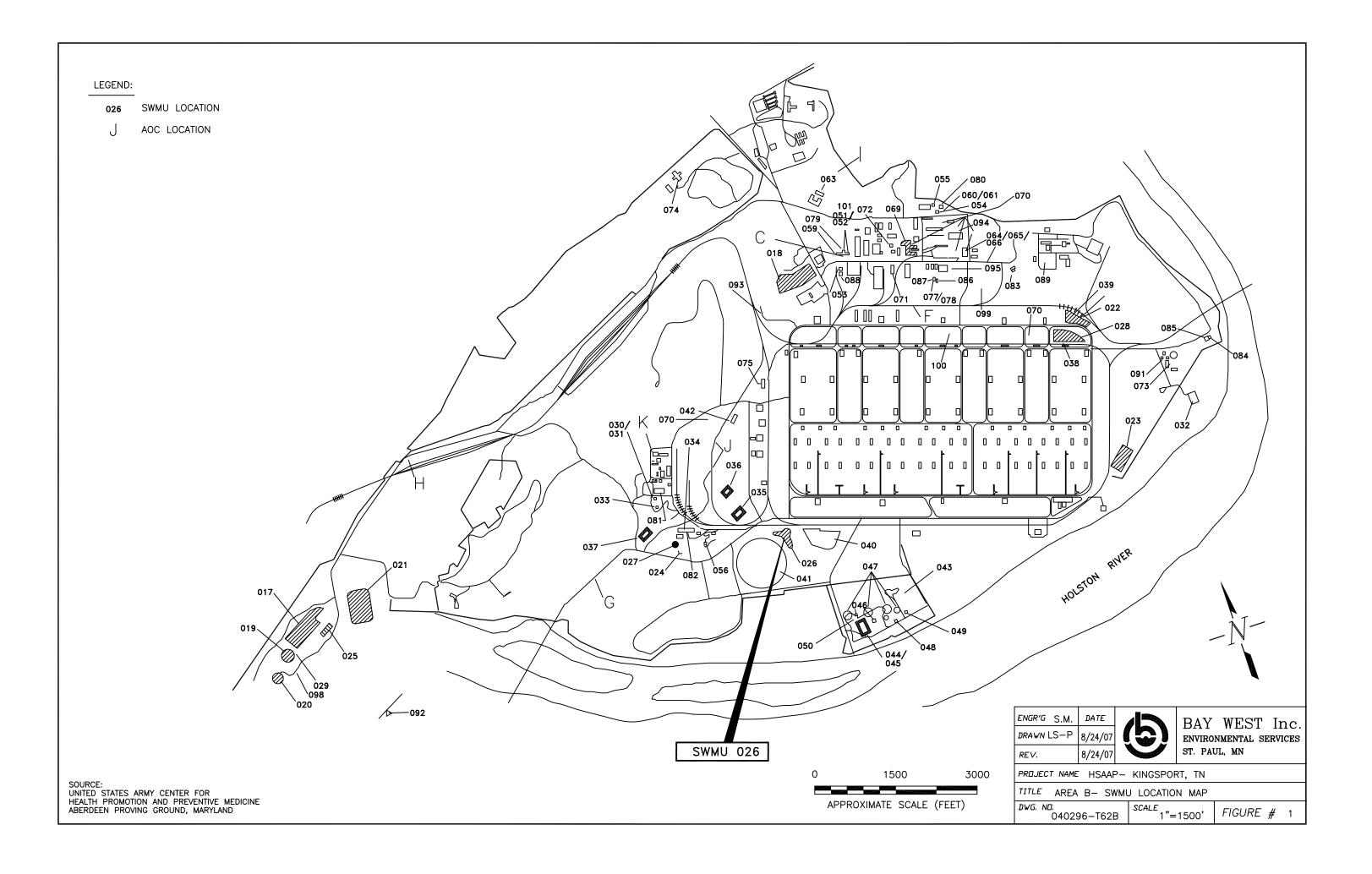
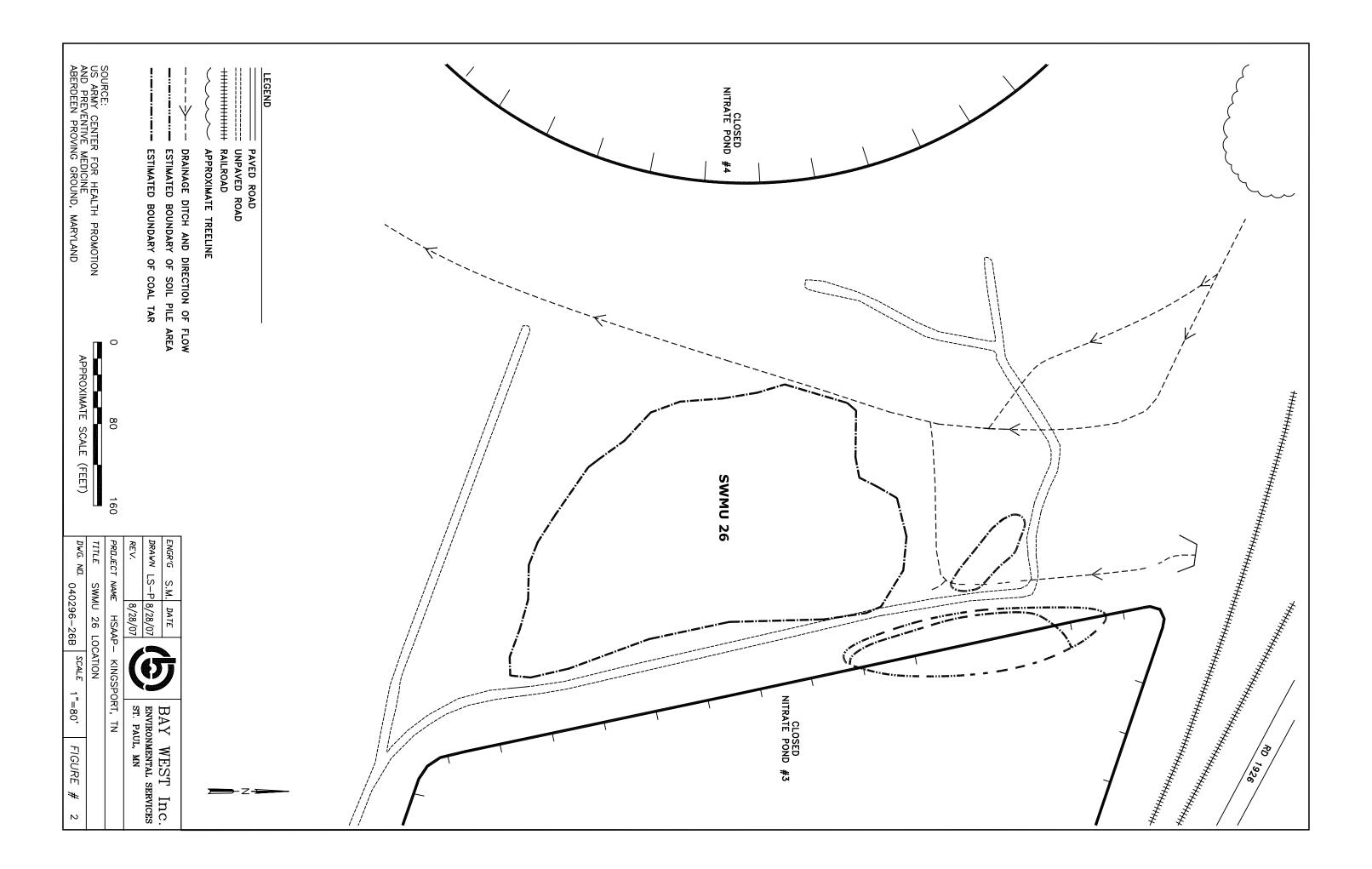
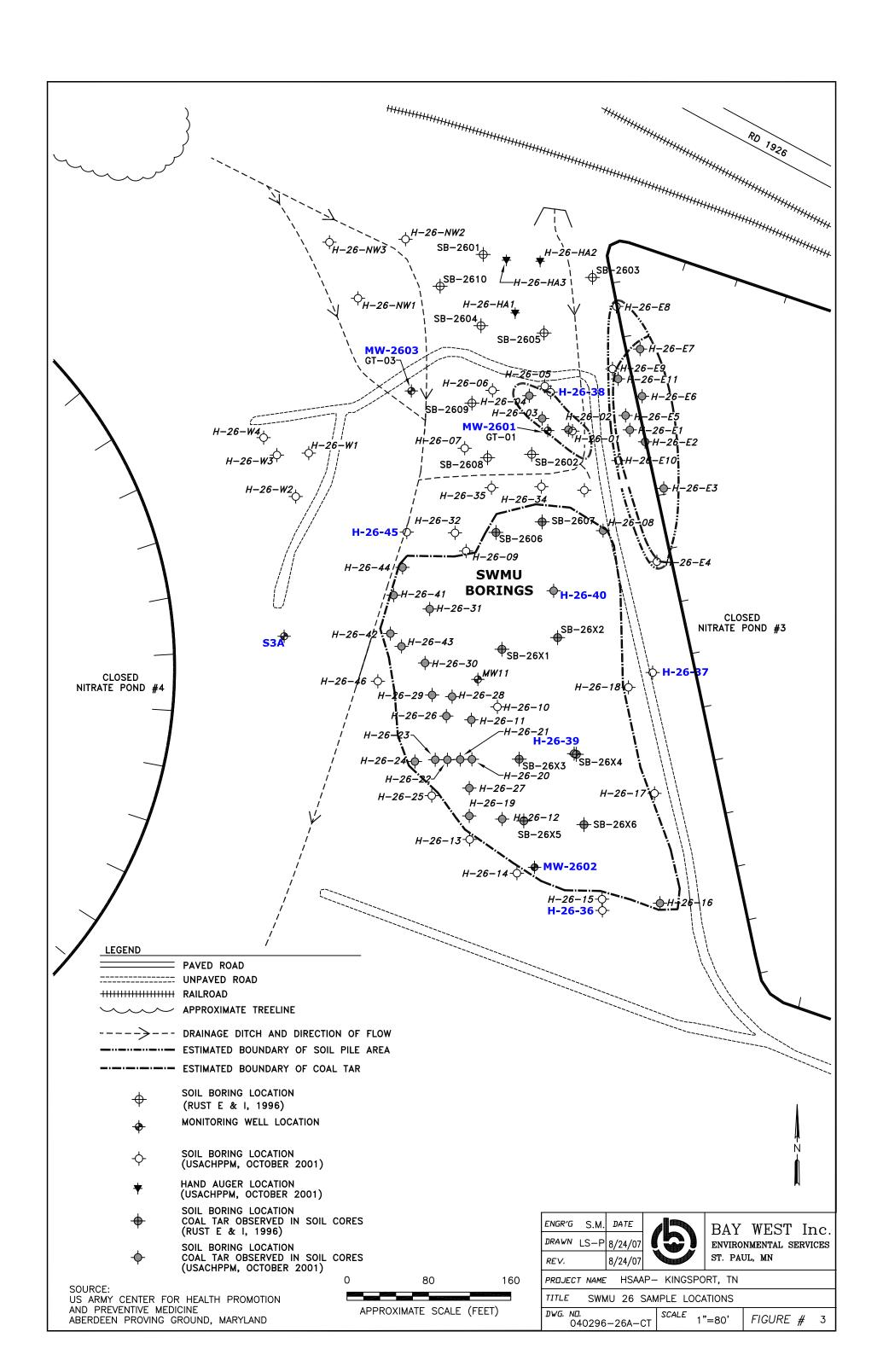
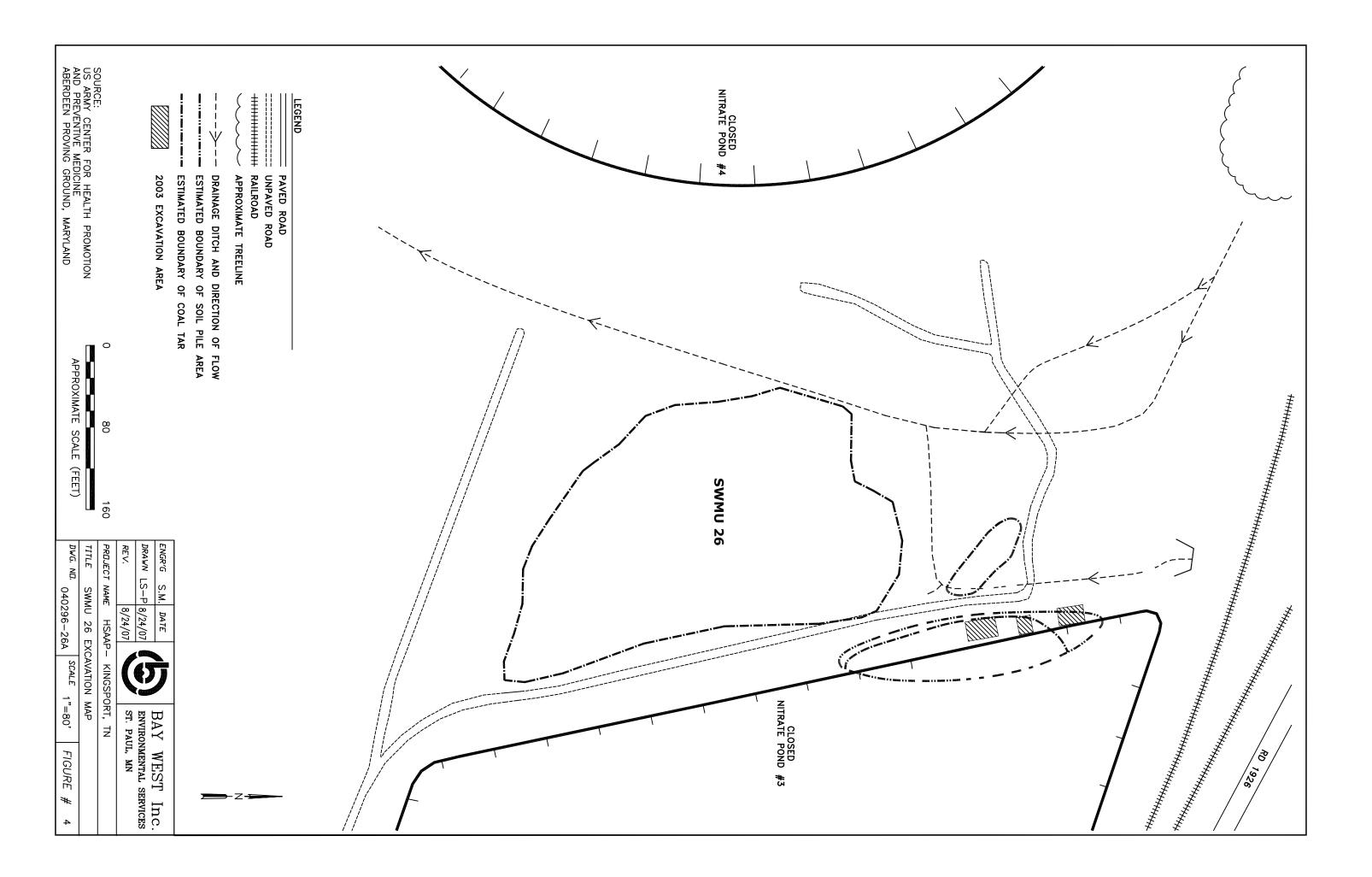


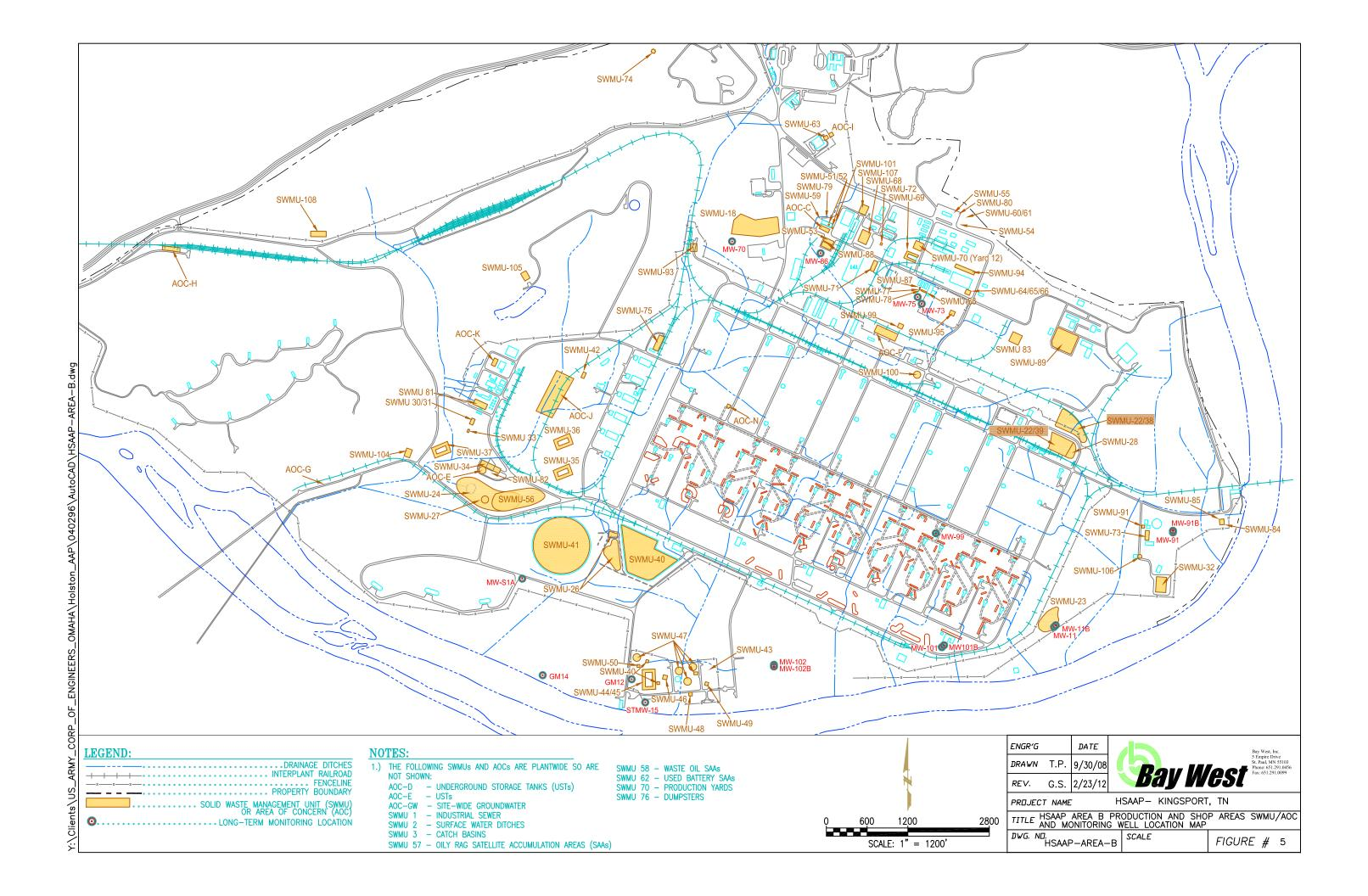
Figure 2 SWMU 25 RFI Surveyed Soil Boring Locations











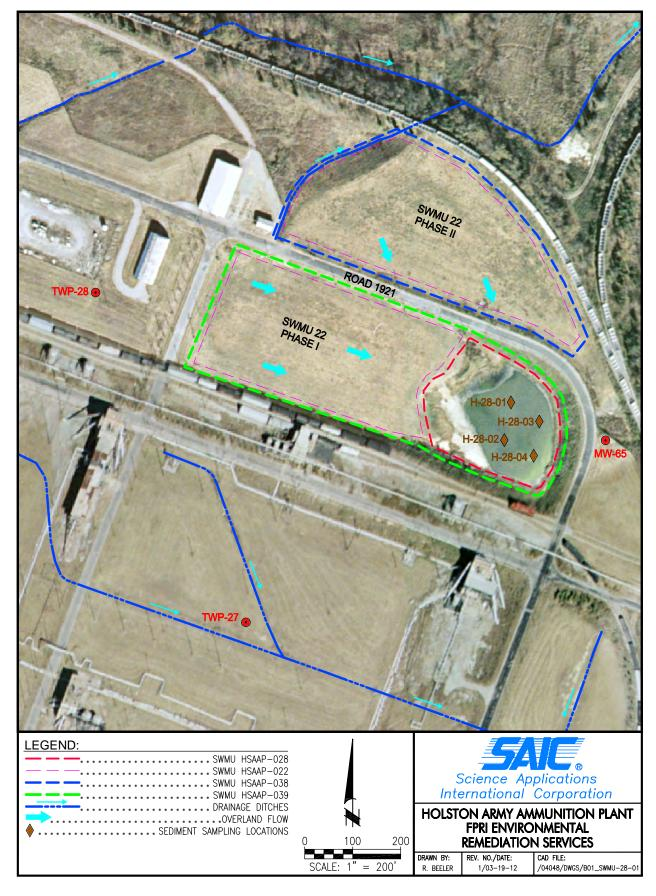


Figure 2. SWMUs 22, 28, 38, and 39 Site Map

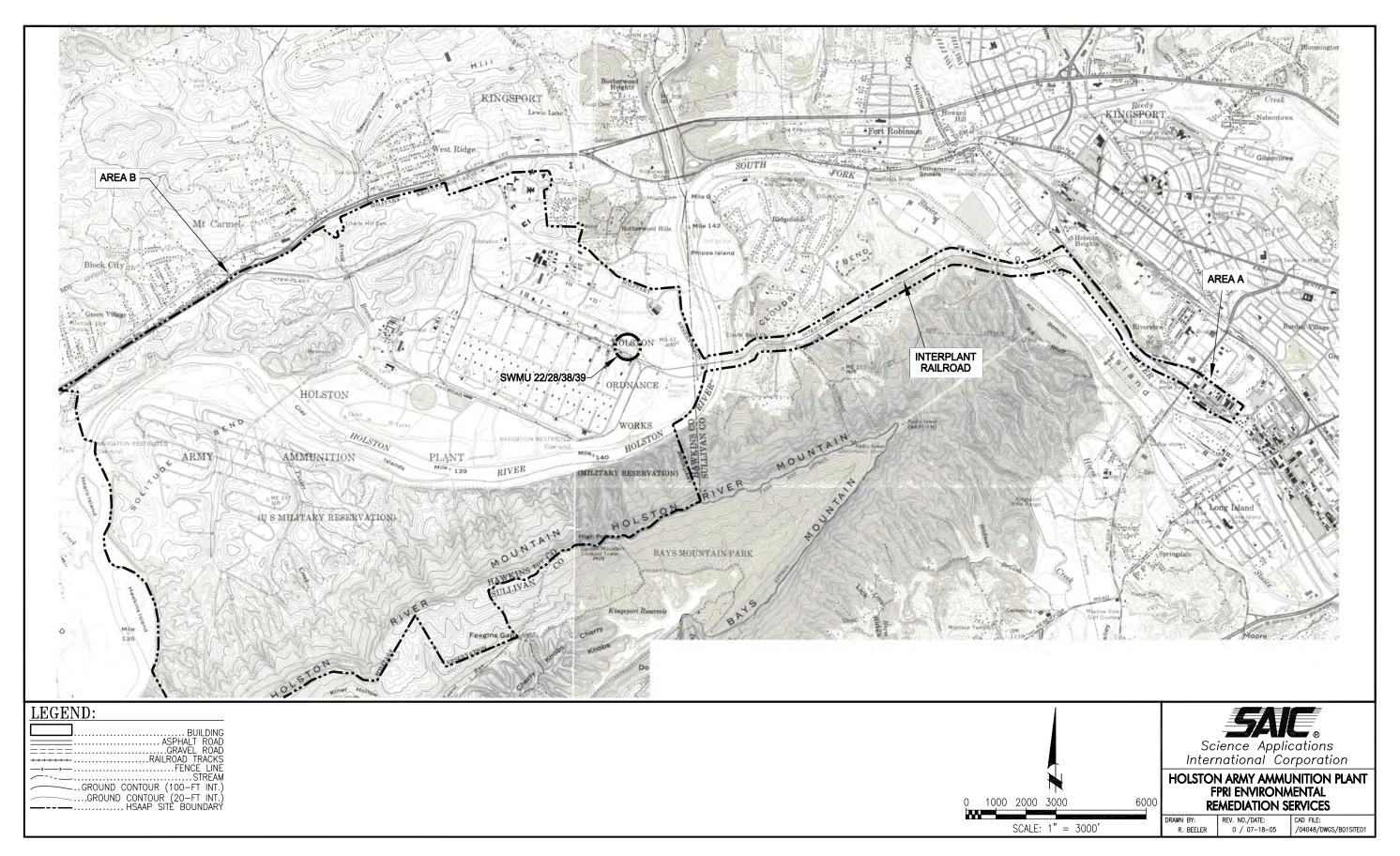


Figure 1. HSAAP Site Map

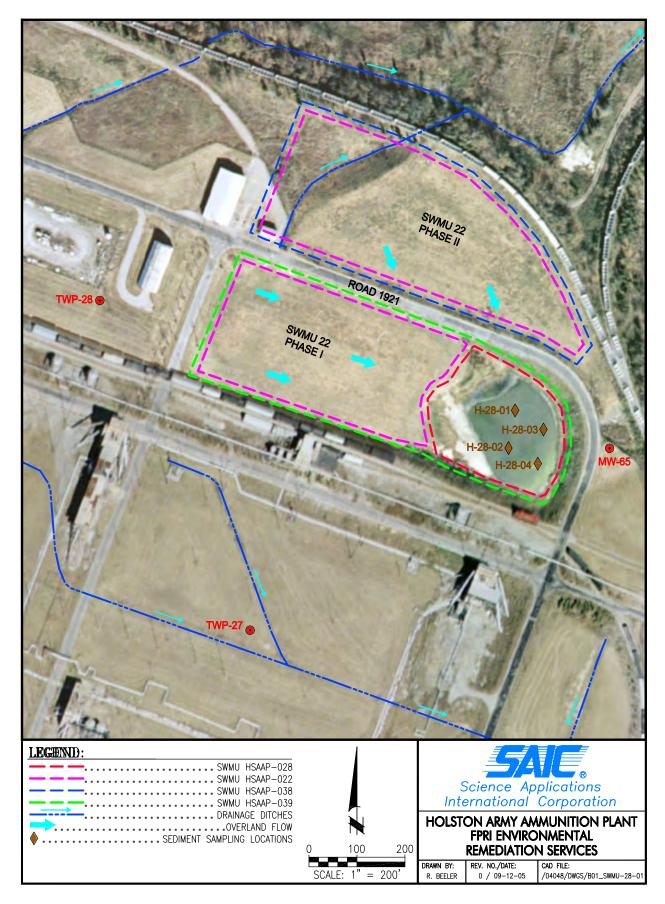


Figure 2. SWMUs 22, 28, 38, and 39 Site Map

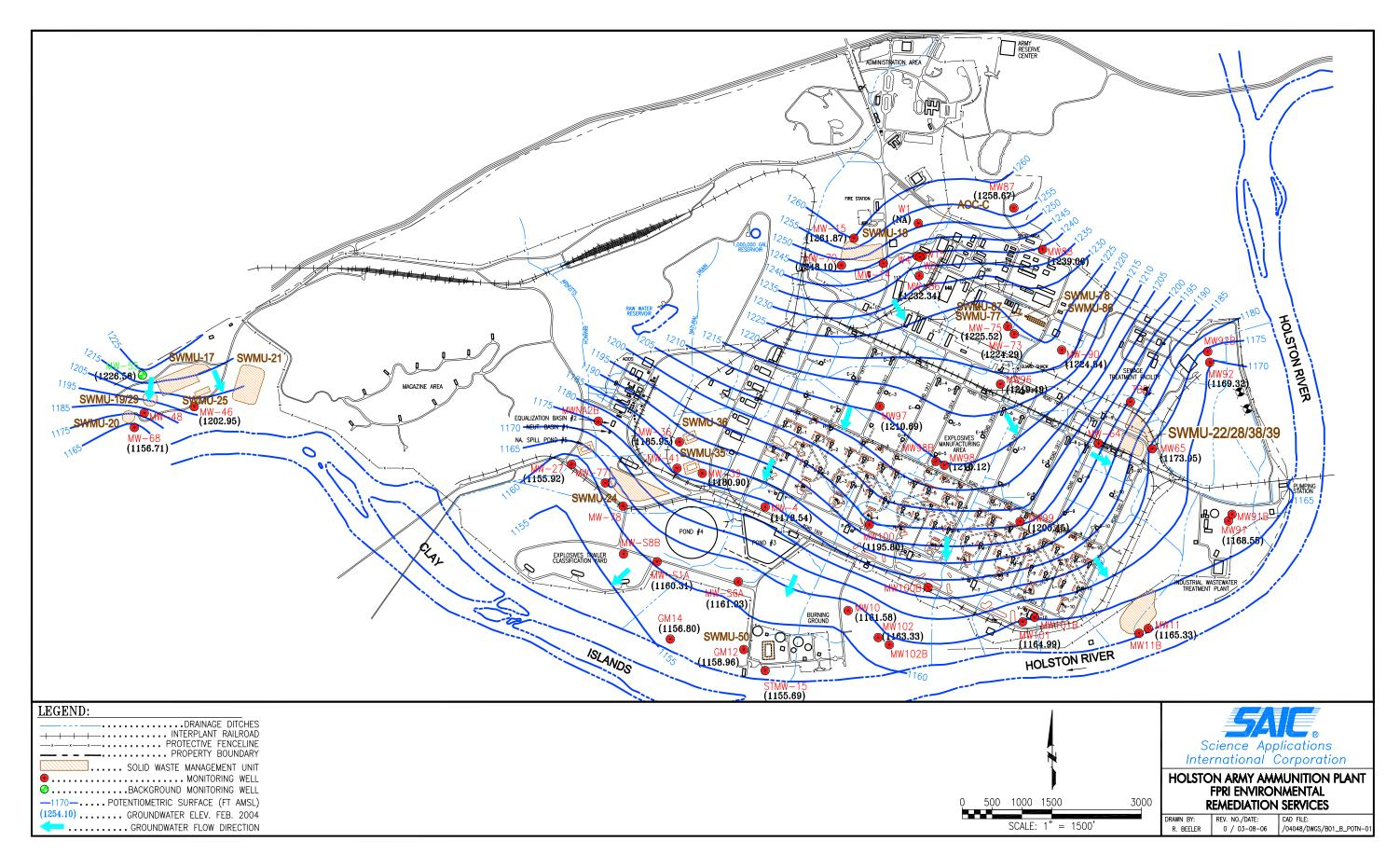
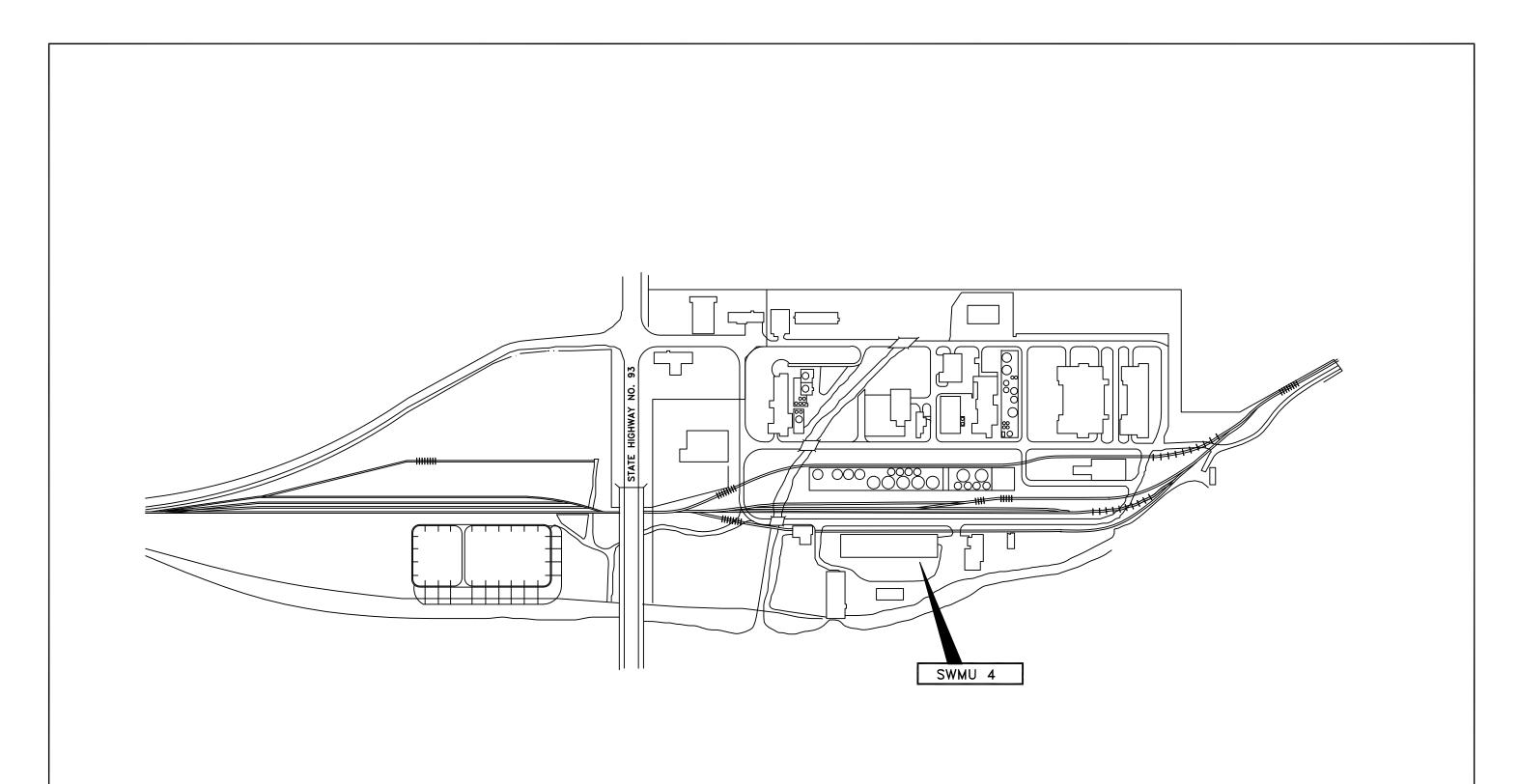



Figure 3. Potentiometric Surface in the Vicinity of SWMUs 22, 28, 38, and 39, February 2004







ENGR'G	S.M.	DATE	4
DRAWN	K.M.	4/23/05	
REV.		4/12/06	1

BAY WEST Inc. ENVIRONMENTAL SERVICES ST. PAUL, MN

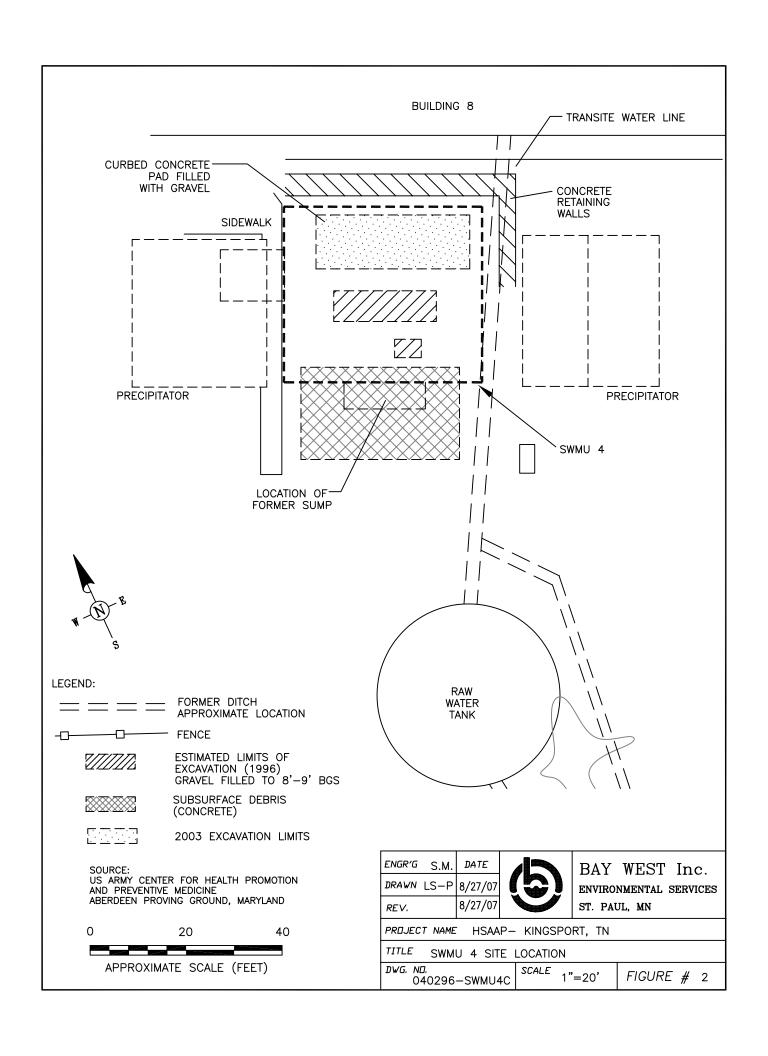
PROJECT NAME HSAAP- KINGSPORT, TN

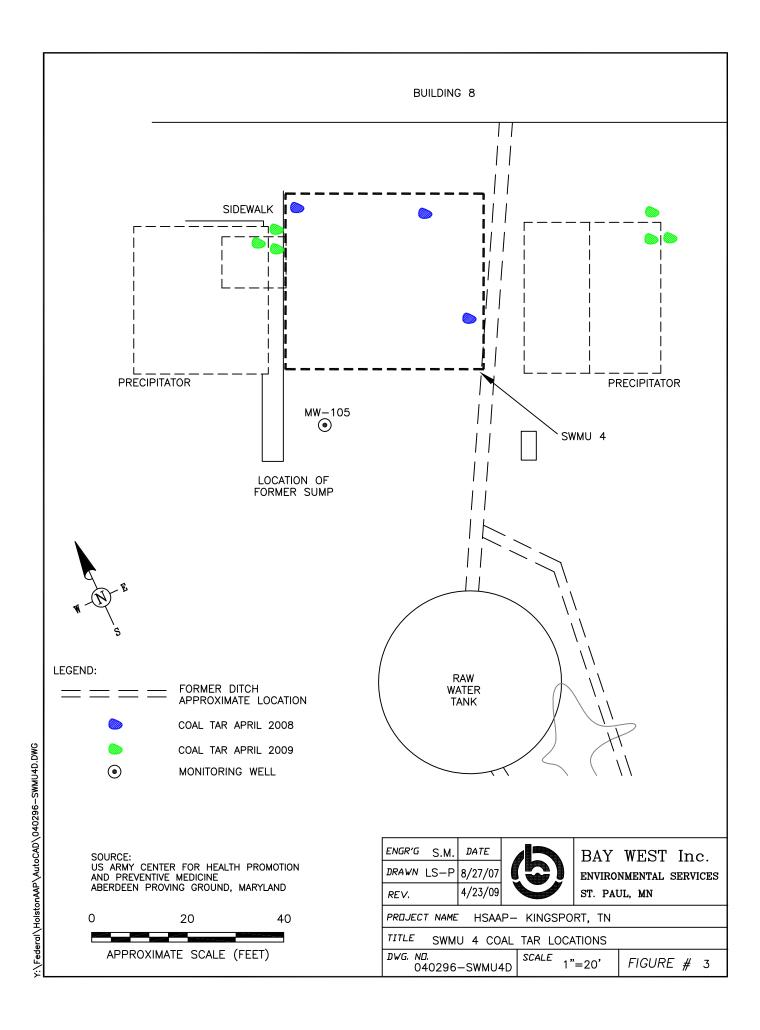
TITLE AREA A- SWMU 4 LOCATION MAP

DWG. ND. 060097-AOCB-B1 SCALE 1"=300'

FIGURE # 1

SOURCE: UNITED STATES ARMY CENTER FOR HEALTH PROMOTION AND PREVENTIVE MEDICINE ABERDEEN PROVING GROUND, MARYLAND





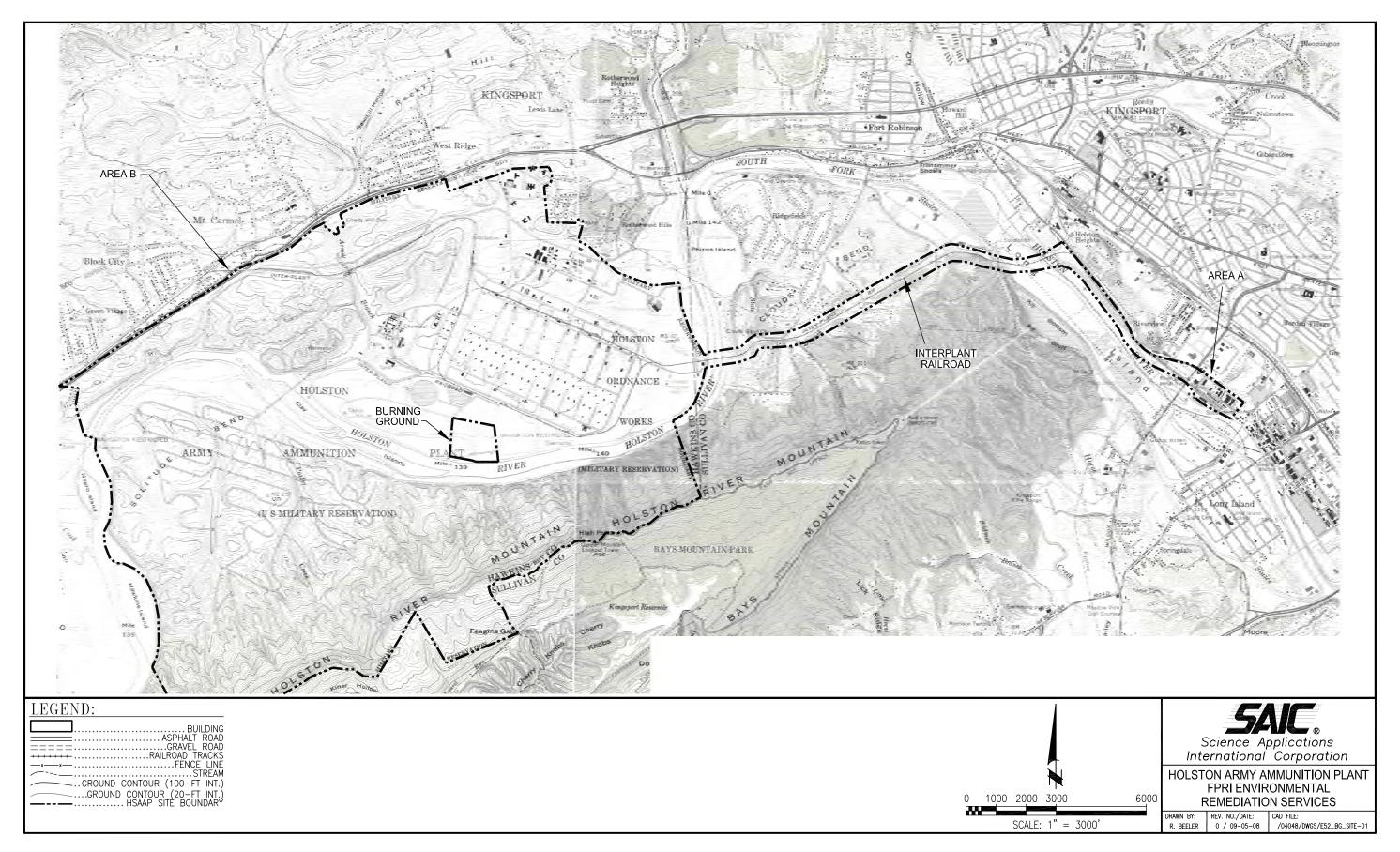


Figure 1-2. HSAAP Site Map

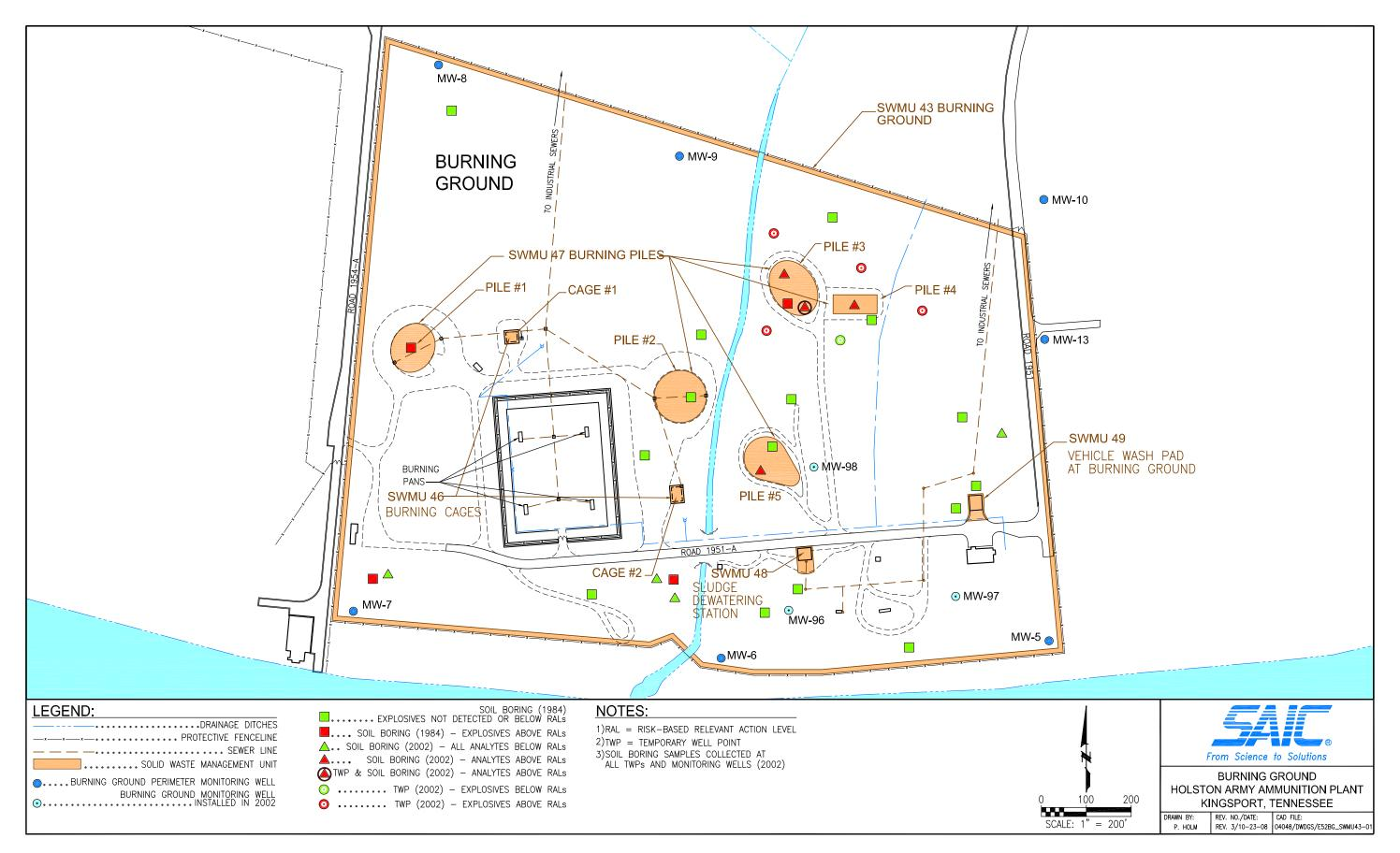


Figure 2. Location of SWMUs 43, 46, 47, 48 and 49 at the Burning Ground

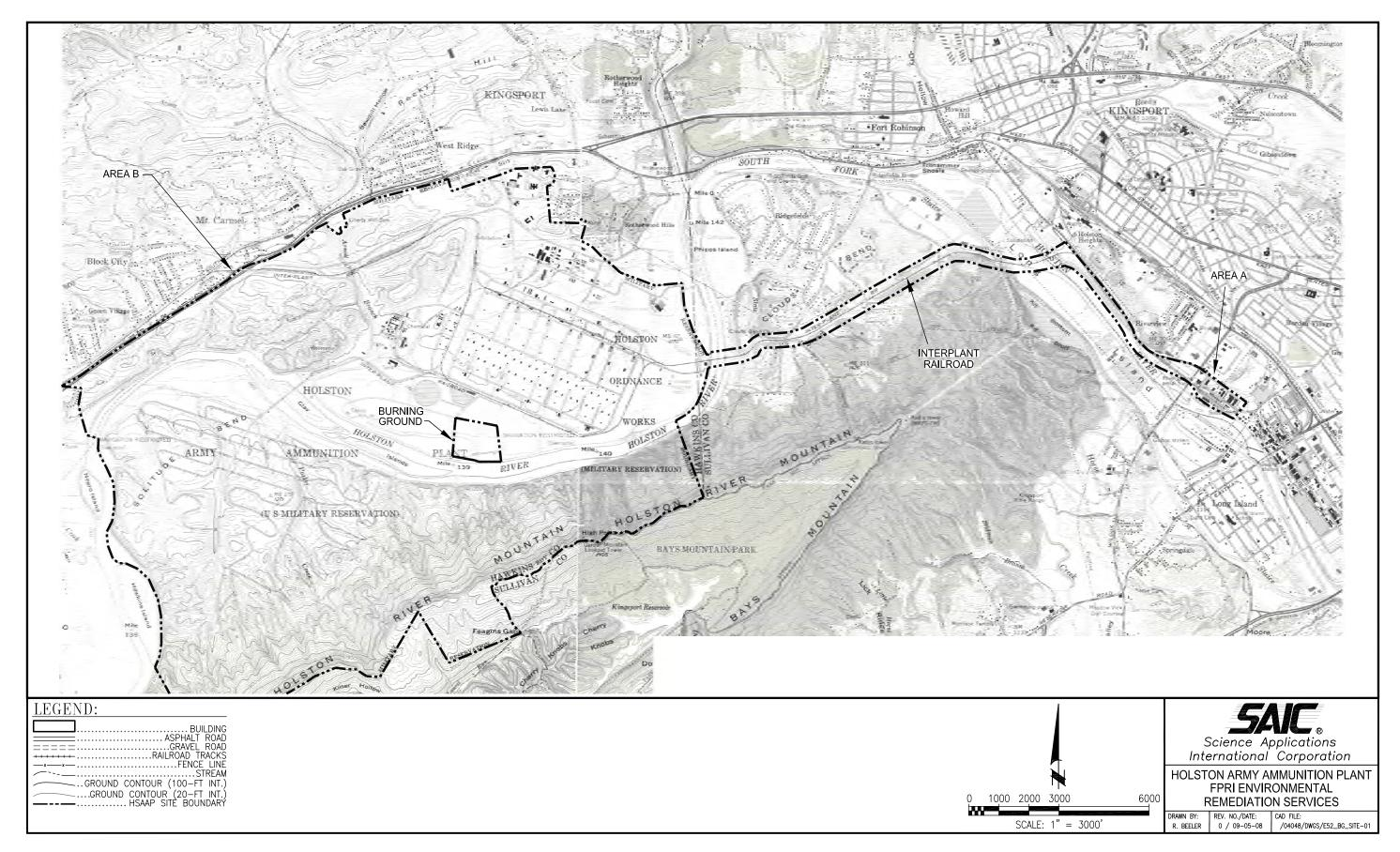


Figure 1-2. HSAAP Site Map

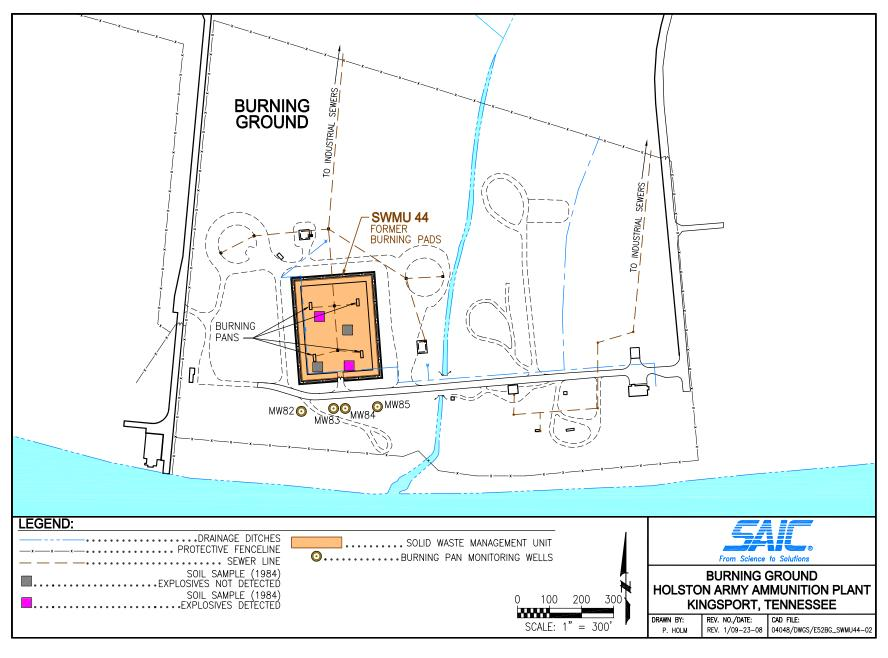


Figure 2. Location of SWMU 44 at the Burning Ground




Figure 1-2. HSAAP Site Map

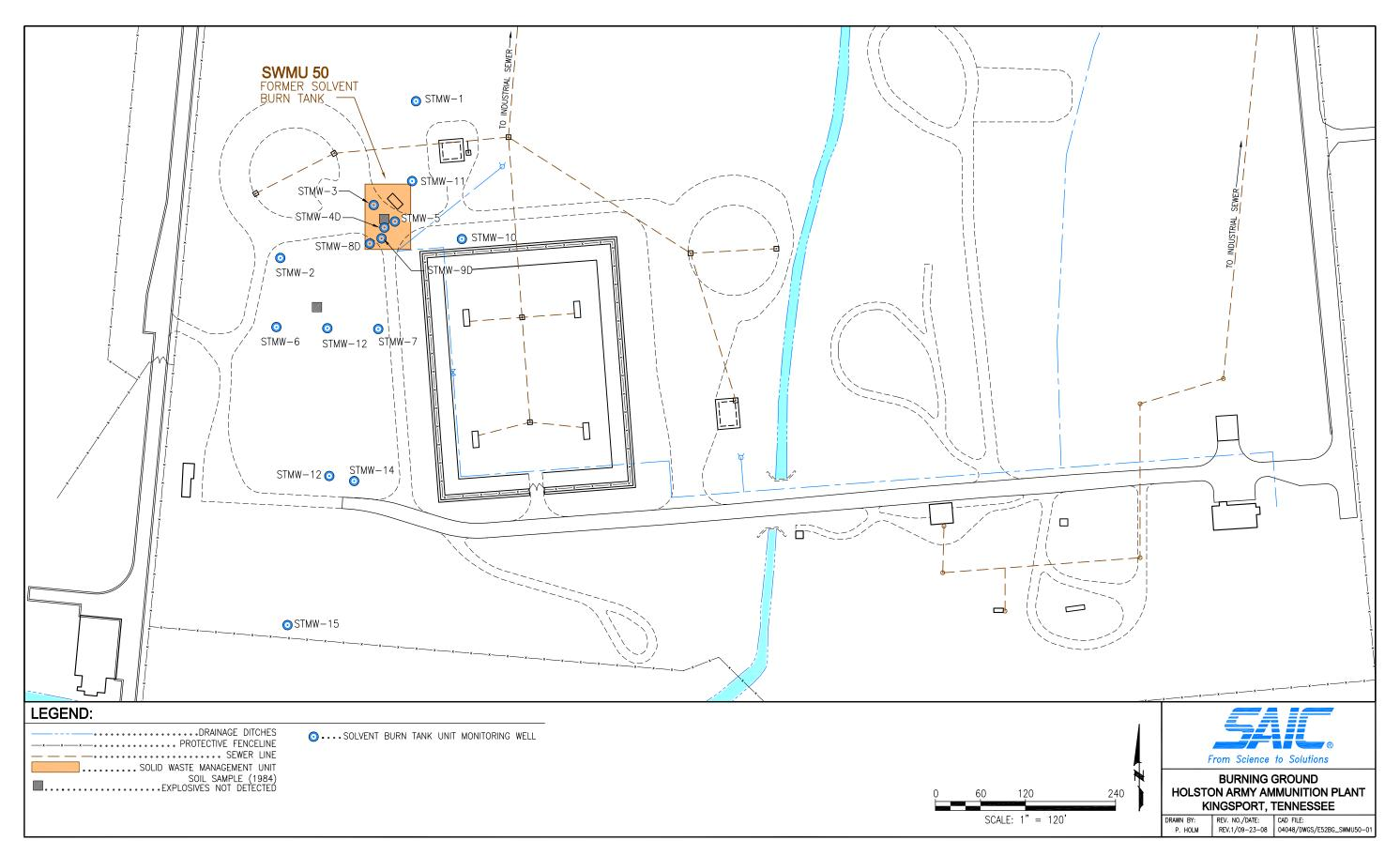


Figure 2. Location of SWMU 50 at the Burning Ground